
Earth System Research Laboratories Global Monitoring Laboratory Taking the pulse of the planet

Research Questions Driving Long-Term Monitoring of Atmospheric Composition

NOAA

- Tracking Greenhouse Gases and Understanding Carbon Cycle Feedbacks - The Global Monitoring Laboratory (GML) is a world leader in producing regional to global-scale, long-term measurement records that allows quantification of the most important drivers of climate change today.
- Monitoring and Understanding Trends in Surface Radiation, Clouds, and Aerosols - GML makes longterm, continuous, high frequency, climate-quality measurements of the surface radiation budget and its



GML operates atmospheric baseline observatories in four locations, including Utqiaġvik (Barrow), Alaska. (NOAA photo)

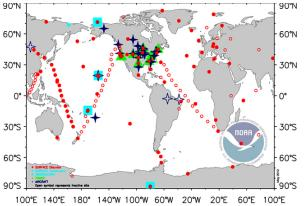
components at several locations across the continental U.S. and around the globe.

• **Guiding Recovery of Stratospheric Ozone** - GML's unique long-term observational records have led to improved understanding of the production and fate of stratospheric ozone and the compounds and processes that influence ozone's abundance, addressing a key element of the Clean Air Act.

What NOAA's Global Monitoring Laboratory does for the nation

• Long-term reference networks of atmospheric composition provide measurements of:

- Greenhouse gases for understanding climate variability and change.
- Stratospheric ozone, ozone-depleting gases, and UV radiation measurements to ensure timely recovery of stratospheric ozone.
- Aerosols and black carbon, which influence radiation at Earth's surface where weather and climate begin.



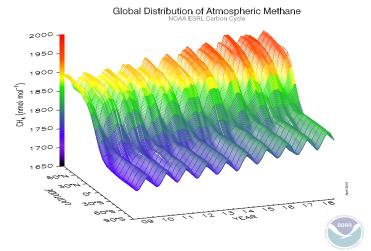
Measurement sites in GML's atmospheric carbon cycle monitoring network (NOAA image)

Improves research and modeling

- Reference Networks ensure quality of broader global observing systems.
- Key information is readily available for initiating and validating models and satellite retrievals.
- All data are available to partners and the public in near-real-time.
- The long term records consist of calibrated data that are comprehensive and unassailable.
- These records provide the basis for national and international assessments of the Earth System.

Recent Findings

- **Greenhouse gases** are increasing in the atmosphere at unprecedented rates.
- **The ocean and land** continue to remove about half of CO₂ emitted each year despite rising emissions.
- **Ozone-depleting gases** continue to decline in the atmosphere but NOAA identified significant anomalous emissions from east Asia.
- **The ozone hole** over Antarctica appears to have stabilized and is expected to begin recovery soon, with inter-annual exceptions, (e.g., 2015).
- Solar radiation variability over the United States drives variability in climate/weather and influences crop yield.
- **Rising atmospheric methane** so far does not appear to be the sole result of arctic release or natural gas production.

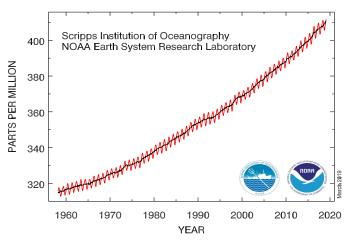


Pole-to-pole growth rates of atmospheric methane (NOAA plot)

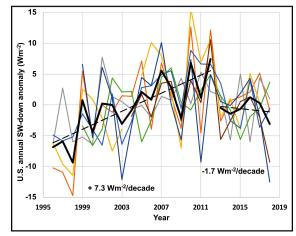
Contact

Bryan Cole Office of Legislative & Intergovernmental Affairs National Oceanic & Atmospheric Administration 1315 East West Highway Silver Sping, MD 20910-3282 Phone: 301 734-1126 Email: Bryan.Cole@noaa.gov





Atmospheric Carbon Dioxide at Mauna Loa, Hawaii (NOAA plot)



Solar radiation trend for the U.S. - the "0" horizontal line represents the national average from 1996 through 2018. Significant brightening at the surface occurred from 1996 to 2012, followed by a return to average solar for the next six years.

What's Next

Strengthen and enhance NOAA's Reference Network for atmospheric composition

- Reinforce and modernize NOAA's Atmospheric Baseline Observatories (e.g., Mauna Loa, Barrow, Samoa).
- Expand spatial resolution to include regional, policy-relevant information.
- Continue to support national and international observing systems with standards and quality assurance.
- Continue to engage the scientific community in improving understanding of the Earth System.